Salud, Ciencia y Tecnología - Serie de Conferencias. 2024; 3:402

doi: 10.56294/sctconf2023402

Category: STEM (Science, Technology, Engineering and Mathematics)





#### **ORIGINAL**

# Location based Access Privileges and Controlling the Clustering in Sustainable 5G Challenges

# Privilegios de acceso basados en la ubicación y control de la agrupación en desafíos sostenibles de 5G

R. Manivannan<sup>1</sup> , S. Manikandan<sup>2</sup> , R. Vadivel<sup>3</sup>, S. Sophana Jennifer<sup>4</sup>

Cite as: Citar como: Manivannan R, Manikandan S, Vadivel R, Sophana Jennifer S. Location based Access Privileges and Controlling the Clustering in Sustainable 5G Challenges. Salud, Ciencia y Tecnología - Serie de Conferencias 2024; 3:402. https://doi.org/10.56294/sctconf2023402

Submitted: 12-06-2023 Revised: 31-08-2023 Accepted: 02-01-2024 Published: 03-01-2024

Editor: Dr. William Castillo-González

#### **ABSTRACT**

Considering the new gathering of enlisting and communicated interchanges propels with the immense advancement of the Internet, the Web, and Adaptable Correspondences, the accompanying stage is supposed to be the Convenient Web. The central responsibility of the Compact Web is to satisfy client needs for wherever, at whatever point induction to information and organizations, including Region Based Organizations (LBS). An original LBS management that is relevant to the Flexible Promoting sector is presented in this paper. Numerous Web-enabled terminals will be transported, making the Versatile Web a reality for the vast majority of users. Mobile terminals and/or mobile networks can now pinpoint the terminal's location on Earth with increasing precision. The paper presents a model for collaborating on area scopes with services, an engineering to facilitate the Web-based disclosure of area scopes with services, a map of object handles to one or more contact addresses, and the possibility for a mobile client to select different types of information results for yielding in accordance with their momentum. These key research challenges are essential for advancing the development of LBS and establishing an examination plan for LBS to positively shape the future of our portable data society. These research challenges include issues related to the center of LBS development (such as positioning, displaying, and correspondence), evaluation, and analysis of LBSproduced information, as well as friendly, moral, and behavioural issues that arise as LBS become a part of people's daily lives.

**Keywords:** 5G; Location Based Services and Administration; Clustering; Challenges.

## **RESUMEN**

Teniendo en cuenta la nueva reunión de alistamiento e intercambios comunicados propulsa con el inmenso avance de Internet, la Web, y Correspondencias Adaptables, la etapa de acompañamiento se supone que es la Web Conveniente. La responsabilidad central de la Web Compacta es satisfacer las necesidades de los clientes en cuanto a la inducción a la información y a las organizaciones desde cualquier lugar y en cualquier momento, incluidas las Organizaciones Basadas en la Región (LBS). En este documento se presenta una gestión LBS original que es relevante para el sector de la Promoción Flexible. Se transportarán numerosos terminales habilitados para la Web, lo que hará que la Web Versátil sea una realidad para la gran mayoría de los usuarios. En la actualidad, los terminales móviles y/o las redes móviles pueden determinar la ubicación del terminal en la Tierra con una precisión cada vez mayor. El documento presenta un modelo para colaborar

© 2024; Los autores. Este es un artículo en acceso abierto, distribuido bajo los términos de una licencia Creative Commons (https://creativecommons.org/licenses/by/4.0) que permite el uso, distribución y reproducción en cualquier medio siempre que la obra original sea correctamente citada

Department of Computer Science and Engineering. E G.S. Pillay Engineering College. Nagapattinam, Tamil Nadu, India.

<sup>&</sup>lt;sup>2</sup>Department of Information Technology. E.G.S. Pillay Engineering College. Nagapattinam, India.

<sup>&</sup>lt;sup>3</sup>Department of Computer science and Engineering, B.N.M Institute of Technology, Bangalore, India.

Department of Computer Science and Engineering. Panimalar Engineering College. Chennai, Tamil Nadu, India.

en ámbitos de área con servicios, una ingeniería para facilitar la divulgación basada en la Web de ámbitos de área con servicios, un mapa de asas de objetos a una o más direcciones de contacto, y la posibilidad de que un cliente móvil seleccione distintos tipos de resultados de información para cederlos en función de su impulso. Estos retos de investigación clave son esenciales para avanzar en el desarrollo de LBS y establecer un plan de examen para que LBS configure positivamente el futuro de nuestra sociedad de datos portátil. Estos retos de investigación incluyen cuestiones relacionadas con el centro del desarrollo de los LBS (como el posicionamiento, la visualización y la correspondencia), la evaluación y el análisis de la información producida por los LBS, así como cuestiones amistosas, morales y de comportamiento que surgen a medida que los LBS pasan a formar parte de la vida cotidiana de las personas.

Palabras clave: 5G; Servicios Basados en la Localización y Administración; Agrupación; Retos.

#### **INTRODUCTION**

The following is how the rest of this paper is organized. In the second section, we provide fundamental definitions of Area Based Services (LBS), illustrate their development process, and conduct a brief market analysis. In the third portion we present our motivation for taking a gander at such organizations and we give a blueprint of our proposed organization for the flexible promoting region. In the fourth section the specific pieces of the structure which maintains the proposed organization are presented thoroughly. Drives in far off correspondence progressions and versatile Web engaged contraptions like high level cell phones and PDAs, have enabled overall Web accessibility and widespread Web based figuring and organization dispersal (Dey, 2021). (1,2)

Flexible handling is the development which gives the significant, definite information to the ally in time whenever and any spot (Hohl, 2021). People could interact adaptable data with the information structure to get accommodating information at whatever point through the new period of adroit supplies: convenient PC, vehicle, and handset accordingly much as watch, which are of versatile enrolling ability. People's fundamental needs can be met by information about time, place, and content. In addition, the position is the most important data when people are in a variety of situations, particularly precise position data in a critical situation.<sup>(3,4)</sup>

Area based applications would incredibly profit from nonexclusive systems for supporting the relationship between network assets and actual space, be that as it may, existing frameworks are normally founded on be, in the fifth segment a potential plan of action is proposed. At last, in the 6th segment we give our ends and bearings for future work.

#### **Related Works**

In this article, we study the nonstop improvement in LBS and propose a new researchagenda for the space of LBS, completely plan on moving further LBS research and stimulatecollective undertakings. Notwithstanding the tenacious troubles in LBS that were recently depicted in LBS research plans (Raper et al., 2021a; Jiang and Yao (2016)), we focus on the most recent challenges. In 2000 Float Inc. has conveyed a white paper which (precisely to our viewpoint) recognizes three improvement adventures for Region Based Organizations. (5,6)

The original refers to services in which the endorser is required to physically provide his position data to the framework. The following era (current administrations) refers to local administrations in which the supporter's location can be determined, albeit with limited precision. Finally, the third era refers to services in which the endorser's location is precisely located and which are able to illuminate or caution the endorser about events based on his situation (the endorser does not need to initiate the assistance; the inception is dependent on triggers based on his or her preferences).<sup>(7,8,9)</sup>

Compact information organizations or adaptable applications, severally, can be apportioned into two classes depending upon the manner in which information access is controlled: general data administrations, area based services (LBS) and flexible area based applications that use area data as perhaps the main boundary (Clarke, 2021)<sup>(10)</sup>, all access data without considering the client's current area.

interface, blend, and learn. This investigation plan in like manner hopes to add to propelling the usage of geospatial information and headways in our overall population. In the following, we begin by looking at the ongoing evaluation of LBS research over the past few years (Area 2). The examination strategy is discussed in Section 3, along with the obstacles and potential solutions to these obstacles. In Segment 4, we summarize the consistent area of LBS, as well as question about whether there exists a Region Based Science (LBScience). Finally, in Section 5, we close this article and investigate how the assessment neighborhood coordinate to convey LBS to a higher level.2. Raper et al., in the Journal of Location Based Services' first two issues, describe the LBS research's ongoing progress. 2017a, 2020b) provided a fundamental overview of the LBS research field. Progressing years have seen quick advances in LBS with the unending evolvement of cells and correspondence

## advances.(11)

Research on LBS has been moved nearer from different disciplines and alternate points of view. We examine the major trends in the LBS industry over the past ten years, focusing primarily on the areas of use areas, application conditions (both indoor and outdoor), setting mindfulness, user interfaces, and evaluation and analysis of LBS data. (12) More various applications In 2021, Raper et al. (2021) gave a total review on the application fields of LBS. They demonstrated that the largest groups of LBS applications were portable aids and route frameworks (such as vehicle route systems and passer-by route frameworks). Versatile aides can be viewed as convenient, region tricky and information rich electronic advisers for the client's environmental factors'. They frequently provide tour guides, "you-are-here" maps, and features for tourism and recreation. Route systems (such as for people who drive or walk) are designed to make it easier for people to complete errands in unfamiliar environments. While convenient helpers and course structures continue to be a portion of the major LBS applications and are at this point being improved (for instance achievement based route and joining of steady traffic information). (13)

## **Location Access Control System**

LBS (Area based Help) is arisen as versatile administrations in view of the area data of versatile clients, which is given via transporter (Roth, 2020). In most cases, the following components make up LBS: 1) Spatial area gained (area stage), (2) LBS the board, (3) Data communication, (4) Math data framework (GIS), (5) Portable station, (6) activity administration supply. The three types of mobile location technology are as follows: network unattached area, terminal unattached area, and related area, which consolidate network unattached area and terminal unattached area. This is a key technology of LBS. These innovations stress especially on various heading, which fulfil the request of transporter and client on accuracy, cost, covered scope, gear terminal, etc.



Figure 1. Applications of Location based services

There are two parts to the area-based help processes as a whole: 1) how hardware can get its topographical area data and send it to a location-based application server (such as a Web server or mobile trade server); and 2) how the server can use the given geological data to return the appropriate response or perform relevant tasks based on the assistance. This reaction ought to incorporate the client's solicitation of the significant area-based assistance data, such as where is the shopping center, transport stop, closest café, and so on".

The example of a positioning system, such as a GPS: Use the free GPS collector to determine the pseudo-irregular level, GPS area technique (see figure 1), and so on. Additionally, eliminate the area error caused by the satellite clock, area model, ionosphere time delay, lower atmosphere time deferral, and SA (Special Accessibility), among other factors. over time, the treatment process.) is integrated into the versatile station itself; There is no need for those additional conventions. Due to the costs of these calculations, it may be necessary to use different kinds of equipment to get and handle area data, which necessitates using different conventions and correspondences between the equipment and the locating elements. In the accompanying

period of distant correspondences (5G, 5G or UMTS (The UMTS Conversation)), these additional substances and parts are standardized and they are known as Region Organizations (LCS)(5GPP TS 03.71 V 8.8.0). In the second section, the transaction between the device and the application server is carried out.

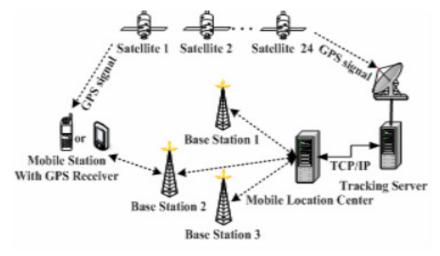


Figure 2. Location based Process - GPS

#### **Layered Simulation Process - Location Clustering**

The framework engineering of an area-based help should be versatile and versatile, so it ought to have the accompanying qualities: - The help needs to give information of different sorts (geographic, spatial-common, and semantic). Facilitates the instrument for coordinating any informational collection and transforming it into a single truth model that covers multiple geographical locations. This information could really be gotten from different sources. The majority of area-based services are standard or are currently offered to mobile phone users via WAP or SMS. The SMS feature is included in every GSM phone, and many of them also support WAP. A telephone with WAP capacities costs under \$80. This suggests that various clients can in a brief moment make use of the area organizations gave. Furthermore, area-based administrations, which habitually require a ton of transfer speed, will profit from the shift from GSM to GPRS, and that implies a huge expansion in the transmission capacity accessible for information correspondence over cell phones (from 15,6 Kbps to 235 Kbps). Finally, new phone models like communicators and media phones are slowly making their way onto the market. These telephones have better approaches to showing data (like UIs with additional photos, buttons, and not simply message).

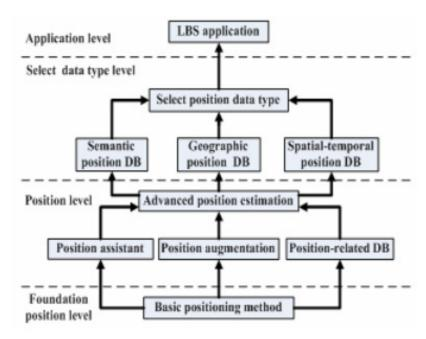


Figure 3. Layered Processing system with multiple protocols

#### 5 R. Manivannan, et al

To prod further LBS research and strengthen total undertakings in our rapidly propelling portable data society, we acknowledge that it is fundamental to encourage a cross-cutting assessment plan, recognizing the key investigation questions and troubles that are significant for fulfill the rising cultural requirements of LBS. The improvement of this investigation plan was arranged as an action of the LBS working together examination neighborhood, prevalently contains experts from GI Science, map making, geometrics, exploring, software engineering, and social sciences. We identified a rundown of key research challenges that ought to be addressed in order to bring LBS to a higher level in order to more likely benefit our human culture and climate in light of the recommendations in the 31st section as well as the criticism and consequences of the studio and conference session.

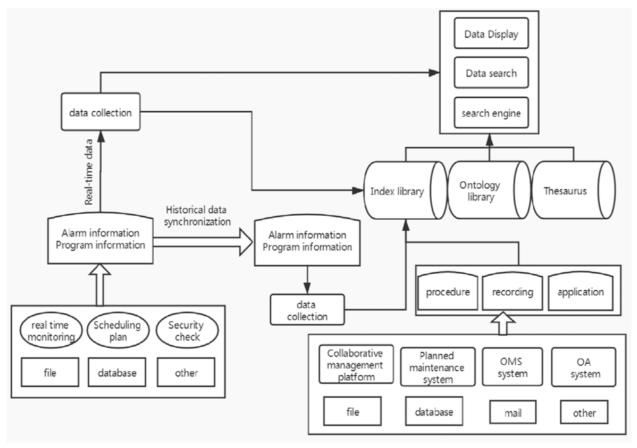


Figure 4. Layered Location based Processing system for complete Management

We proposed an engineering (see figure 4) to facilitate the Web-based disclosure of area assembly services. This engineering would map object handles to at least one contact address so that a mobile client could intelligently select a variety of sort of information results that met their requirements. This engineering - a system for Web/Web LBS application development is presented as display, investigation, and management of spatial-transient position data, semantic position data, and geographic position data, as well as executive devices. Web/Web LBS value is right now through Web/Web open to wide horde of non-ace clients, having unimportant program advancement to zoom into their spatial-temporary data, or semantic data. The designing is totally established on a standard Web (HTTP) server, LBS application besides, informational index server and a Web program, used to deliver requesting to a Web server and show the results in HTML plan.

## Implementation

We talked about climate of area-based administrations which are administrations working in portable correspondence organizations, 5G and planned for the most part for public overall. The versatile climate gives great chances to new administrations; However, it also imposes restrictions that must be taken into consideration when designing the services. The foundation of this LBS applications support the 5G organization, the following age correspondence organization, and the WLAN organization. The different Area Administration (LCS) determinations for 5G what's more, GSM networks are normalized by the Third Era Organization Undertaking (5GPP). With regards to LBS, situating strategies give organizes for the most part in worldwide WGS 84 directions. Notwithstanding, a ton of information are accessible in various projections and direction frameworks around the world. Among LBS a rich measure of various information assortment and digitization

techniques are utilized and new strategies are constantly evolved. GPS was a significant advance at the time, and laser scanning now offers many new opportunities, particularly for the generation of 3D models.

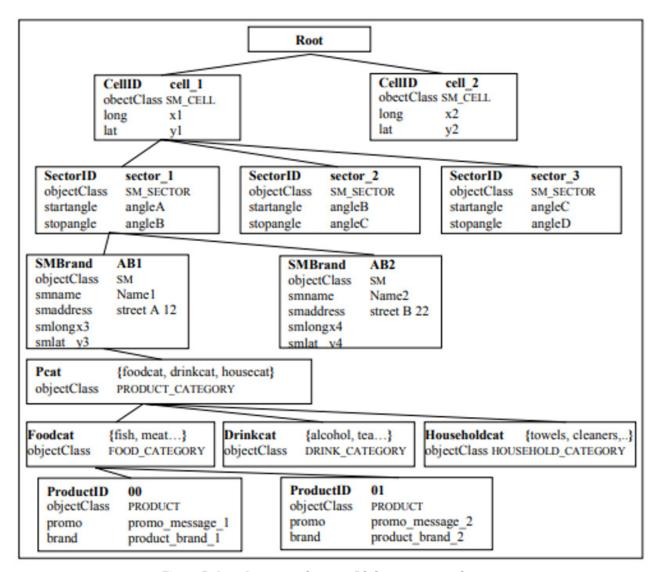


Figure 5. Data Repository System - 5G Communication Systems

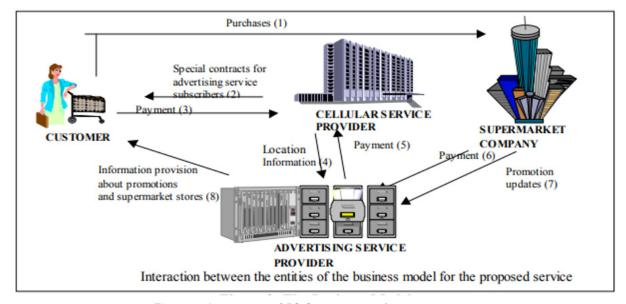
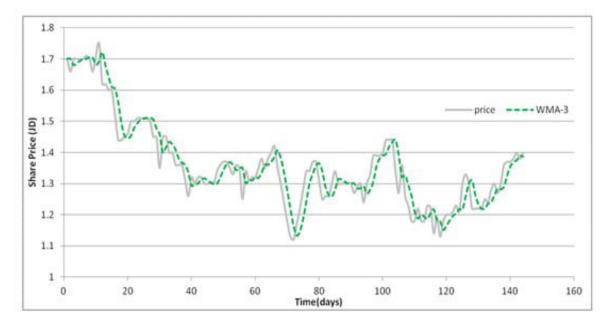


Figure 6. Integration of 5G Generation with existing systems

# 7 R. Manivannan, et al

Then again, a portable climate forces stringently limitations on LBS in this manner creation an interest for data pertinence: The bandwidth of mobile networks is limited, the latency is high, and the cost is high. - Versatile terminals have restricted memory, restricted computational power, and restricted show screen size. - At the point when LBS is now and again utilized in crisis and exceptional climate, for example, emanant call administrations, situating following of criminal got away from jail and so forth, it requires exceptionally in accuracy of service.

Table 1. Location based accuracy result using Glomosim				
Nodes	Coverage	Bandwidth (Mbps)	Turnaroud Time	Accuracy
5	5,10,25	100	3,25	92
	· · ·		,	92
10	5,10,25	100	3,45	94
25	5,10,25	100	4,56	95
50	5,10,25	100	4,45	96
100	5,10,25	100	6,21	96



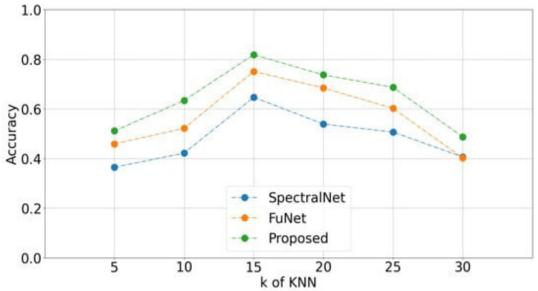


Figure 7. Representation various algorithm results using 5G

	Research challenges in Location Based Services
Ubiquitous Positioning	<ul> <li>How can we determine an object's position in indoor environments and adverse GNSS conditions? Can sensor fusion help?</li> <li>How can we 'standardise' the service interface of indoor positioning solutions?</li> <li>Can guidelines on the levels of positioning accuracy and reliability required for various LBS application domains be developed?</li> </ul>
Modelling	<ul> <li>How can indoor environments be modelled to support effective LBS applications?</li> <li>How can context of a mobile user, as well as its dynamics be modelled in LBS?</li> <li>How can personalisation and context-aware adaptation be provided in LBS?</li> <li>Which level of automation should the adaptation process have?</li> <li>How can LBS be designed to support collective actions, tasks, and activities (LBS for group users)?</li> </ul>
Communication	<ul> <li>How can relevant information be communicated to LBS users in an optimal way to facilitate their decision-making and activities in space?</li> <li>How can we employ newly emerging mobile devices (e.g. smart watches, smart glasses) for LBS applications?</li> <li>How can visual, sound, and tactile methods be meaningfully integrated to effectively communicate spatial information in LBS?</li> </ul>
Evaluation	<ul> <li>How can a comprehensive framework for evaluating LBS applications be developed, considering UI, user properties and skills, cognition, device and service properties, environmental factors, and social aspects?</li> <li>How can lab-based and field-based evaluation be effectively combined in LBS research?</li> </ul>
Analysis of LBS-generated data	<ul> <li>Data models of LBS-generated data</li> <li>Analysis of LBS-generated data</li> </ul>
Social and behavioural implications of LBS	<ul> <li>How do LBS influence people's spatial abilities? How can we design LBS that facilitate people's activities and decision-making without harming their spatial abilities?</li> <li>How do LBS influence the way people interact with each other and their behaviours in different environments?</li> <li>What are privacy and ethical issues in LBS? How can we best address users' privacy and ethical concerns in LBS? How do LBS influence/change our understanding of privacy and ethics, as well as our responses to them?</li> <li>What are the business models of LBS?</li> </ul>

Figure 8. Result of various comparison protocols and representations

### **CONCLUSION**

In this article, we have presented the development of LBS layer and the designing to help the disclosure of region put together organizations with respect to the Internet, region based guide, map object handles to no less than one contact addresses, adaptable client might pick different sort data results for yield agreeing his/ her ongoing need. For the mobile advertising sector, we developed a data framework supported by an Area-Based Support and proposed a reasonable action plan to support this Support. We developed a distributed architecture that is "open" in order to encourage service dependability and fault tolerance. Standards-based technologies served as the foundation for our implementation. We decided for put the multifaceted nature on the organization side instead of the client device, where we chose an essential and easy to use UI.

#### **REFERENCES**

- 1. S. Manikandan, N. Poongavanam, V. Vivekanandhan and T. A. Mohanaprakash, "Performance Comparison of Various Wireless Sensor Network Dataset using Deep Learning Classifications," 2022 IEEE 2nd International Conference on Mobile Networks and Wireless Communications (ICMNWC), Tumkur, Karnataka, India, 2022, pp. 1-4
- 2. B. Wagar's master's thesis is titled "Location Tracking Techniques, Particularly in a CDMA Environment." Accessible at: http://www.personal.psu.edu/clients/b/x/bxw175/newres.htm
- 3. Document outlining service requirements for location-based services. Amendment 1.0.0. GSM-NA Administrations Working Gathering, GSM Affiliation Administrations Master Rapporteur Gathering, 2021

#### 9 R. Manivannan, et al

- 4. K.C. Clarke, Map making in a Portable Web Age, Procedures of the twentieth Global Cartographic Meeting, Beijing, China, pp.1481-1488, 2021
- 5. Context-aware Web Applications Using the PinPoint Infrastructure, Roth, J., 2022 IADIS International Conference
- 6. Sumi, Y.; C-MAP: A Study by T. Etani, S. Fels, N. Simone, K. Kobayashi, and K. Mase, Context-aware mobile assistant for exhibition tours is being developed. Social Connection and Communityware, Japan. The UMTS Discussion, www.umts-forum.org
- 7. Llana AJO, Ruiz JAZ, Claudio BAM. Quality of service and citizen satisfaction in a Lima district municipality. Southern Perspective / Perspectiva Austral 2023;1:17. https://doi.org/10.56294/pa202317
- 8. Gaze-Informed Location-Based Services," by V. Anagnostopoulos, M. Havlena, P. Kiefer, I. Giannopoulos, K. Schindler, and M. Raubal, 2017. International Journal of Geographical Information Science, Volume 31, Issue 9: 1770-1797, 2021
- 9. S.Manikandan, M.Chinnadurai, D.Maria Manuel Vianny and D.Sivabalaselvamani, "Real Time Traffic Flow Prediction and Intelligent Traffic Control from Remote Location for Large-Scale Heterogeneous Networking using TensorFlow", International Journal of Future Generation Communication and Networking, ISSN: 2233-7857, Vol.13, No.1, (2020), pp.1006-1012
- 10. "Development of a WiFi and RFID Based Indoor Location and Mobility Tracking System 10," Bai, Y., 2016. "Car Navigation-Computing Routes That Avoid Complicated Crossings," by J. M. Krisp and A. Keler, 2015. "Global Diary of Geological Data Science29 (11), 2021
- 11. Dionicio RJA, Serna YPO, Claudio BAM, Ruiz JAZ. Sales processes of the consultants of a company in the bakery industry. Southern Perspective / Perspectiva Austral 2023;1:2-2. https://doi.org/10.56294/pa20232.
- 12. Manikandan, S, Chinnadurai, M, "Effective Energy Adaptive and Consumption in Wireless Sensor Network Using Distributed Source Coding and Sampling Techniques",. Wireless Personal Communication (2021), 118, 1393-1404 (2021)
- 13. "Exploring Context-Aware User Interfaces for Smartphone-Smartwatch Cross-Device Interaction," by Y. Kubo, R. Takada, S. Buntarou, and S. Takahash, "IMWUT1 (3): 1-21, 2022
- 14. Viera EJH, Meléndez NMN, Claudio MCM, Ruiz JAZ. Selection process in the Operations area of a company in the ecological sector. Southern Perspective / Perspectiva Austral 2023;1:13-13. https://doi.org/10.56294/pa202313.
- 15. A. Tang, J. Grundy, and L. D. M. Lam, "Heuristics-Based Indoor Positioning Systems: A systematic review of the literature Journal of Location Based Services, Volume 10, Issue 3: 178-211, 2020

# **FINANCING**

The authors did not receive funding for the development of this research.

# **CONFLICT OF INTEREST**

The authors declare that there is no conflict of interest.

## **AUTHORSHIP CONTRIBUTION**

Conceptualization: R. Manivannan, S. Manikandan, R. Vadivel, S. Sophana Jennifer.

Research: R. Manivannan, S. Manikandan, R. Vadivel, S. Sophana Jennifer.

Writing-original draft: R. Manivannan, S. Manikandan, R. Vadivel, S. Sophana Jennifer.

Writing-review and proof editing: R. Manivannan, S. Manikandan, R. Vadivel, S. Sophana Jennifer.